






Acknowledgement of Country

The Department of Transport and Main Roads (TMR) respectfully acknowledges the Traditional Owners and Custodians of the land and waterways and we pay respect to their Elders past, present and emerging. TMR recognises those whose ongoing effort to protect and promote Aboriginal and Torres Strait Islander cultures will leave a lasting legacy for future First Nations people.



The Queensland Government is committed to providing accessible services to Queenslanders of all cultural and linguistic backgrounds. If you have difficulty understanding this publication and need a translator, please call the Translating and Interpreting Service (TIS National) on 13 14 50 and ask them to telephone the Queensland Department of Transport and Main Roads on 13 74 68.

Contact us for alternative accessible formats. Please email:

bhplanning@tmr.qld.gov.au

This information can also be found on our website: https://www.tmr.qld.gov.au/projects/scarborough-boat-harbour

Copyright

This publication is protected by the Copyright Act 1968.

© The State of Queensland (Department of Transport and Main Roads) 2024. All rights reserved.

Disclaimer

This publication is provided as a source of information only and the State of Queensland makes no statements, representations or warranties about its accuracy or completeness. To the extent permitted by law, the State of Queensland disclaims all responsibility for decisions or actions taken as a result of any data, information, statement or advice, expressed or implied, contained within and excludes all liability (including, without limitation, liability in negligence) for all expenses, losses, damages and costs that may be incurred.





Introduction

Scarborough Boat Harbour is a strategic state-owned maritime public asset and gateway to the Moreton Bay Marine Park and the broader Queensland coastline. The harbour plays an important role in supporting access to a range of maritime, tourism and recreation functions in a dynamic fast-growing region, and is a key focal point and destination for the region and the Redcliffe Peninsula.

Scarborough Boat Harbour's limited space is highly valued by a broad range of stakeholders with both complementary and competing needs and objectives around what the future form and function of the harbour could look like. It is therefore important to plan for the harbour's sustainable long-term future and the Scarborough Boat Harbour Master Plan (master plan) aims to strike a balance between sustaining a working harbour and maritime operations, while enhancing the experience and access for harbour users.

The Scarborough Boat Harbour is one of Queensland's eight state owned and managed harbours that form a network of important strategic maritime public assets.

The Department of Transport and Main Roads (TMR) manages Queensland's state boat harbours to protect and enhance their important strategic maritime function, and to protect and provide access to Queensland's waterways. The state boat harbours also accommodate maritime community groups and clubs, government services and marine rescue. Each harbour plays an important function in its local and regional context, creating a destination that balances sustaining a working harbour and maritime operations, alongside public access and recreation.

The master plan sets out a long-term vision and will serve as a strategic, non-statutory decision-making tool to guide development and implement actions over time. The master plan will be updated, monitored and reviewed, and will be used to inform future detailed planning and investigations, and existing infrastructure planning and prioritisation programs. The master plan has been informed by supporting technical studies and the consultation and engagement of a broad range of stakeholders and the community. This document provides a summary of the consultation and engagement process and insights which helped inform the development of the master plan.

About TMR engagement

TMR has developed the master plan using an evidenced-based approach supported by technical assessments and feedback received from collaborative engagement with Moreton Bay City Council (MBCC), state agencies, tenants, stakeholders and industry, and wider public engagement.

A range of engagement techniques were utilised including digital engagement platforms, interactive maps and surveys, social media, post cards delivered to households, stakeholder workshops, and faceto-face engagement through local pop ups and public forums.

This engagement provided the community and stakeholders the opportunity to find out more and provide feedback on the master plan.

Three phases of consultation were undertaken over the life of the project to inform the master plan which included:



Early community and stakeholder engagement between 9 September 2021 and 24 October 2021



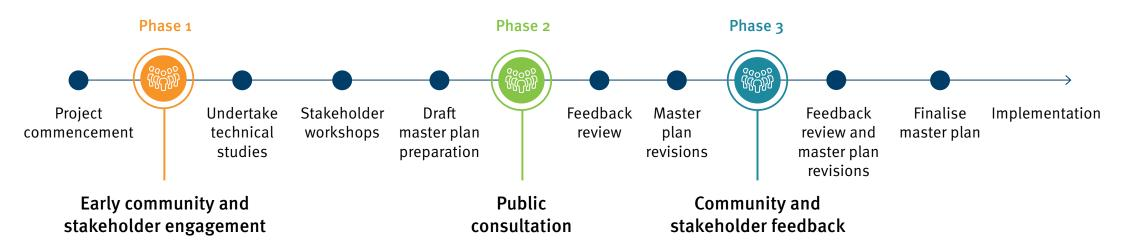
Public consultation

between 13 November 2023 and 11 March 2024



Community and stakeholder feedback

between 10 June 2024 and 24 June 2024



Consultation and engagement overview

What we did



6.5 week engagement

Radio and newspaper advertising

30,000 fact sheets delivered to local residents and businesses

6 pop-up information sessions

403 short survey and interactive map responses, 17 emails

Street 'boat ramp' chats

64,735 social media impressions

3,002 visits to the website

Stakeholder briefings and emails

17 week engagement

7 pop-up information sessions

19,750 post cards delivered

302 submissions

95 emails

16 written

119 survey responses

72 online map responses

1426 draft master plan downloads

5,582 visits to the website

200,300 social media impressions

Stakeholder briefings and notification emails

Dedicated project page and hotline

2 week engagement

Over **130** attendees to a community forum held before the commencement of the two week period

71 short survey responses

10 email responses

464 visits to the project webpage



How we engaged



Media statement and announcements across various platforms



Stakeholder and community workshop



A total of

19,750 post cards delivered



Online survey and pin drop map



A dedicated project hotline



Handwritten and email submissions



7 community pop-ups and information sessions



A dedicated project webpage

Who we heard from

Throughout the community engagement stages, we have heard valuable feedback and ideas from a wide range of community members and stakeholders.



Resident



Recreational harbour user



Visitor



Community group



Club or marina member



Commercial owner/ operator



Harbour worker



Industry organisation



Phase 1

Early engagement summary

TMR undertook a program of early community and stakeholder engagement from 9 September to 24 October 2021 to understand community and stakeholder values about the harbour, as well as ideas about current and future use. An awareness and positioning campaign supported a variety of in-person and online activities during the engagement period.

The findings from this engagement were used to inform the master planning program, including developing background technical studies, draft master plan outcomes and content, and planned engagement activities.

Engagement insights

Feedback identified what would encourage more frequent use of Scarborough Boat Harbour and enhance experiences:



Protection of the natural environment



Continued support and enhancement of the harbour's maritime purpose



Well-planned and improved utilisation of public spaces



Improved public amenities and infrastructure



More events, activities and activations



Improved access and connectivity



The broad range of feedback received provided valuable insights into what the community values about the harbour and what would enhance user and visitor experience. A number of common themes were identified which are outlined below.



Enhance the user experience while preserving what makes the harbour special

The majority of respondents visited SBH frequently (weekly or fortnightly) or routinely (daily). It was noted that while they enjoyed the harbour and did not want to see it change, opportunities were identified that would enhance usage.



Protection of natural environment, supported by education and awareness

The importance of the natural environment, and its protection, emerged as a strong theme in the stakeholder feedback. There was a notable focus on migratory birds as well as marine life. Maintaining the current natural environment while identifying opportunities to protect and enhance it were identified as ways to encourage more frequent harbour usage, as well as an enhanced visitor experience.



Support and enhance the harbour's maritime purpose

Feedback identified that the provision of cost-effective and improved marina facilities would increase opportunities for access and use of the harbour. Examples included the provision of additional boat ramps, fuel facilities, maintenance services, wash down facilities, storage and rubbish management.

Feedback also identified the need to address harbour capacity and noted improved facilities and infrastructure delivery were needed to accommodate growing demand.



Planned open spaces and built form

There was a consistent theme in the feedback received regarding the need to retain the harbour's strategic maritime purpose and character, while also providing open space, opportunities for dining, cafés, and land and water-based amenities.



Improvements to public amenities and infrastructure

Feedback identified a need to improve public amenities and infrastructure at the harbour to enhance the user experience, with examples including toilet facilities, lighting, and increased shade.



Use of public spaces

Feedback identified that there is an opportunity to provide new nature reserves, café event spaces and recreational areas at the existing dredge spoil rehandling facility.



Events, activities and activations

New events and activities were identified in the feedback as a way to enhance harbour use and attract new visitors. Suggestions included the provision of water-based and marine activities such as paddle and boat hire and learn-to-sail services, and convention and maritime educational facilities.

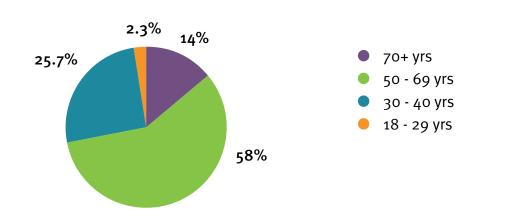


Improved access and connectivity

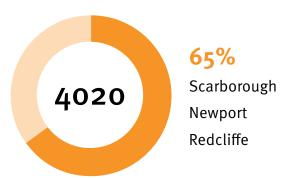
Feedback noted the importance of providing access and accessibility within the harbour and to the surrounding community through pathways, cycleway and water connections. Feedback also identified the need for improved public transport connections to the harbour and enhanced water connections to Moreton Bay.

Feedback profile

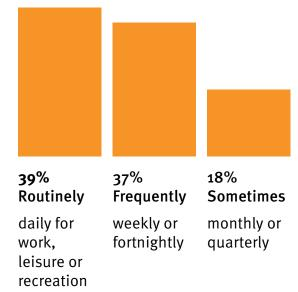




Postcode



How often do you visit?



Relationship with the harbour

61%

I live on the Redcliffe Peninsula

20%

I am a recreational harbour user (motorised)

6%

I am a recreational harbour user (non-motorised)

6%

I am a visitor to Scarborough Boat Harbour and surrounds

4%

I am part of a community group, club or association

2%

I work in Scarborough Boat Harbour

1%

I am a Scarborough Boat Harbour commercial owner or operator

o%

None of the above

Draft master plan released for public consultation - November 2023

The findings from early engagement, additional stakeholder feedback, and the supporting background technical studies were used to prepare the following draft master plan for public consultation.

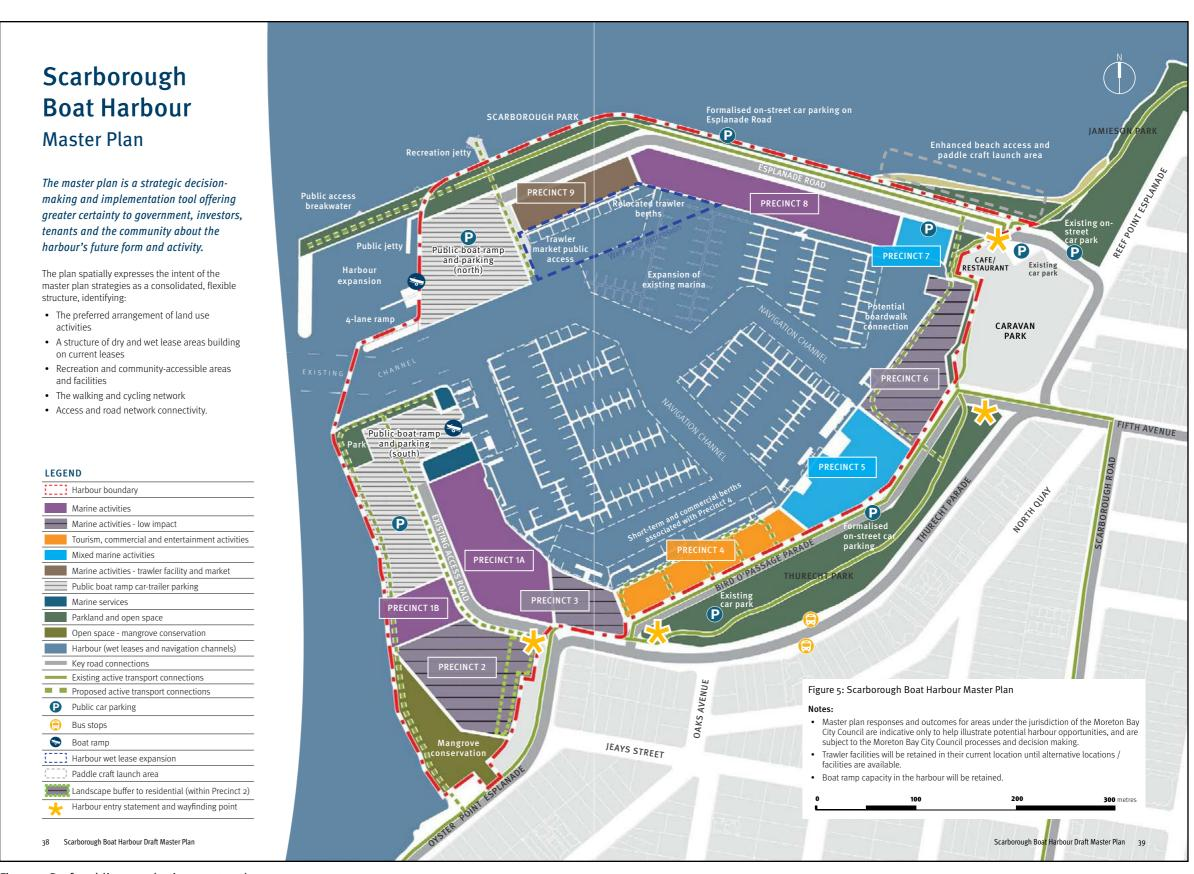


Figure 1 Draft public consultation master plan



Phase 2

Consultation and engagement summary

TMR commenced the second round of consultation on 13 November 2023. It was initially planned to close on 11 December, however in response to community and stakeholder feedback the public consultation process was extended until 11 March 2024. The feedback received had varying views across a wide range of topics which are summarised in the following sections.

Engagement snapshot

Feedback focused on:

- opportunity to achieve more balanced land-use outcomes including:
 - reconsidering the proposed relocation of the state-managed trawler facility and public boat ramps to the harbours northern arm due to safety, traffic and amenity impacts
 - lower intensity activities along the harbours northern arm such as tourism, hospitality and marina related activities
 - greater provision of open space for public recreation and improved public facilities, particularly on the harbours northern arm
 - retaining maritime industry uses within existing locations in the southern arm of the harbour
- providing additional boat launching capacity, supporting parking facilities and ancillary support services to meet current and future demand
- minimising impacts to terrestrial and marine environments including mangroves, birdlife and marine life
- further information was requested on traffic impacts, future building heights and tidal inundation.



Jamieson Park pop-up session - 22 November 2023

Feedback from some stakeholders outlined that the consultation undertaken in Phase 2 was inadequate and that further engagement was required.

A number of common themes were identified across the feedback received. This feedback is summarised in more detail in the following sections.

Uses and activities

Key feedback themes:



Hospitality and tourism



Land use balance



Trawler facilities and access



Commercial activity demand

Key insights from the theme of 'use and activities' include the following:

- potential for the harbour to become a hub for community, tourism, hospitality and maritime education uses, in addition to the focus on maritime industry and service sectors – especially in precincts 8 and 9
- mixed views on the location of the trawler facility and open seafood market
- the need for the harbour to provide a balance between maritime activities and other land uses to provide a more balanced mix of uses
- ideas were proposed such as the introduction of a dedicated maritime education facility
- proposed land uses should take into consideration the character of adjoining residential areas.

Quotes from feedback that represent this theme:

"This area has so much potential for tourism, hospitality and public reaction."

"Modernise the existing facilities to attract tourism."

3

"A few more cafes or restaurants in the area would be nice and dedicated births for tourism boats is good."

"District 8 and 9 ought to prioritise tourism, commercial ventures, entertainment, education and environmentally sustainable activities. This strategy enhances convenience for visitors and tour operators while minimising congestion within the harbour."

5

"We have one opportunity to get the correct balance for the harbour. The current plan needs to be revised to ensure that the harbour becomes a viable tourism and hospitality destination and valuable community asset rather than overly focus on boat repairs and maintenance."

6

"Maintain the fishing trawlers."

Built form and amenity

Key feedback themes:



Height limits



Increased noise



Harbour character



Increased emissions

Key insights from the theme of 'built form and amenity' include the following:

- the need to preserve the visual amenity and views across the northern arm by managing overall height limits and built form
- potential increases in noise and air emissions may impact adjoining residential areas.

Quotes from feedback that represent this theme:

"I have concerns with Precinct 8 and 6. I understand the commercial aspects of these areas and helping to make the area financially viable, my concerns centre around the impact they have to the area."

2

"Height limitations for the proposed buildings. It would be unsightly to see high rise on the spit."

4

"The area could do with a tidy up for sure. The intent is what we like but the execution is way off what the peninsula stands for. There is not a lot to like about this plan as its all about bitumen and buildings."

3

"As a former resident of Thurecht Parade, due consideration needs to be given to the lifestyle of local residents during any construction."

5

"The beautiful northern arm is ideally suited to tourism and hospitality opportunities, not industrial activities which will have a negative environmental and visual impact."

Traffic and car parking

Key feedback themes:







Navigation



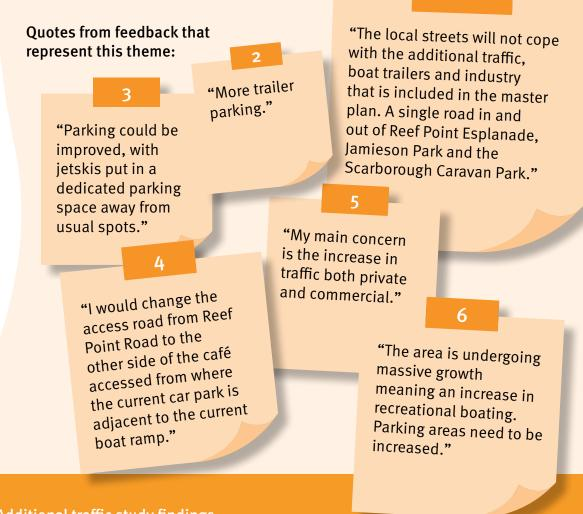
Safety and amenity



Car and boat trailer parking

Key insights from the theme of 'traffic and car parking' include the following:

- concern about the risks and amenity impacts associated with potential increases in traffic volumes at the harbour, in particular to the northern arm
- identification of vehicular access improvements to the northern arm to reduce conflicts between parked vehicles, trailers, boats and commercial vehicles
- opportunity to improve carparking and car-trailer unit parking to meet future demand
- concern master planning process has not sufficiently considered traffic and carparking implications, and additional consideration is required.



Additional traffic study findings

In response to concerns raised by stakeholders regarding traffic and parking, TMR undertook an additional assessment of the existing traffic and parking situation at the harbour to identify current and potential future issues.

Based on industry standards for other similar harbours, the harbour traffic generation at Scarborough has been observed to be higher than other harbours, with Sunday being the busiest day. Importantly, more detailed assessment will be required as the preliminary results support the need for a mix of low scale land uses and associated onsite parking, along with the consideration of alternative vehicle access.

Environment

Key feedback themes:



Mangrove conservation



Flood and tidal inundation



Migratory shorebirds



Flora and fauna protection

Key insights from the theme of 'environment' include the following:

- feedback that the community values local fauna such as migratory and local birds, frogs, lizards, turtles and dugong
- potential impacts to flora and fauna, including the mangrove conservation areas and area used by migratory birds, along with the suggested relocation of the bike path
- dredging and infrastructure development may impact marine ecosystems and the local wildlife, and needs to be considered.

Quotes from feedback that represent this theme:

2

"The Mangrove
Conservation area on
the southern boundary
of the Marina area is a
great area, protect and
promote the remnant of
natural shoreline."

3

"It makes use of the

space and improves

see why any flora and

fauna concerns can't be

addressed as part of the

plan."

things greatly and I can't

"The plan does not address the water inundation issues during king tides and storm surges along Reef Point Esplanade and the entry road to Sea Salt and Vine."

4

"There are a tonne of frogs, birds and reptiles along with the marine life that call this area home."

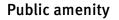
.

"There are a variety of migratory birds that spend their summer in the section of the bay and the foreshore on the western edge."

Public amenity

Key feedback themes:







Green space



Recreational use



Northern arm loop



Connection and access improvement

Key insights from the theme of 'public amenity' include the following:

- the need to increase and protect the extent of available open space
- concerns regarding the conversion of the northern arm into non-green space
- improve public amenities for harbour users, enhancing access for all and creating a destination
- improve footpaths and movement networks to accommodate foot, bicycle and scooter users, including retention of the 'walking loop'.

Quotes from feedback that represent this theme:

2

"Walking and cycling path upgrades would be welcome."

4

"Please make all the parks really cool! Everyone loves going for a walk around here."

1

"I like the elements of the plan that enhance pedestrian walkways close to waterfront areas."

3

"Losing part of the walking loop around the marina that is used by many visitors."

5

"Keeping green area is very important to our future generations."

Infrastructure

Key feedback themes:



Boat ramps



Fuel facilities



Dredge spoil



Enhanced beach access



All tide access

Key insights from the theme of 'infrastructure' include the following:

- there is a need to manage on-water traffic and vessels within the internal channels to avoid safety concerns for boats and maritime vessels
- desire for additional boat ramp capacity within their current locations
- introduce an improved beach access and paddle craft launch area to support aquatic and marine activities
- additional and upgraded fuel facilities are required
- dredging and all tide access is essential, along with increasing pontoons at new ramp locations.

Quotes from feedback that represent this theme:

"Has consideration been given to future maintenance dredging requirements and disposal of the spoil or is it assumed that spoil can always be taken to the dredge spoil area near Mud Island? What happens when this facility is no longer available?"

"Increase the boat ramp offering to accommodate the

increase in boat and jetskis ownership."

"With the growing trend of people buying boats, I think the new boat ramp needs to be increased to include another double ramp / pontoon offering."

3

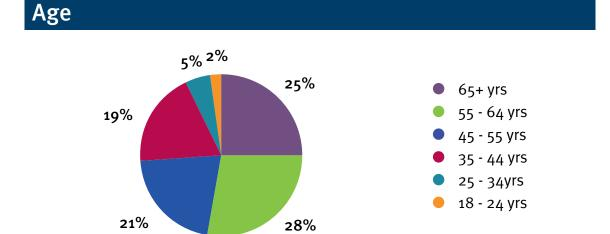
"The concept of additional berthing in precinct 9 is good – but should be for casual visitor/tour berthing – not trawlers."

5

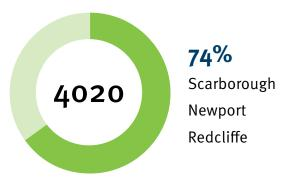
"All tide access is essential."

Feedback profile

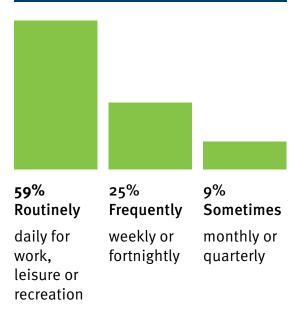




Postcode



How often do you visit?



Relationship with the harbour



Llive on the Redcliffe Peninsula



I am a recreational harbour user (non-motorised)

14%

I am a recreational harbour user (motorised)

13%

I am a visitor to Scarborough Boat Harbour and surrounds

13%

I am part of a club or marina

8%

I am part of a community group

I work in Scarborough Boat Harbour



I am a Scarborough Boat Harbour commercial owner or operator

Draft master plan changes in response to public consultation feedback

Following public consultation, TMR undertook an extensive review and analysis of all the feedback received, and developed a revised draft master plan. The following points summarise these key changes made to the draft master plan:

- providing shared single vehicle and car-trailer unit overflow parking, landscaping and landscape buffer areas in revised Precinct 1B
- retention of trawler facility in existing location in revised Precinct 5
 and investigate enhanced access and function
- maintaining and enhancing existing waterfront marina hospitality in revised Precinct 4
- reconfiguring and enhancing existing public boat ramp in revised
 Precinct 7 and investigate new direct access road to the northern arm of the harbour
- maintaining and enhancing existing marina in revised Precincts
 9A and 9B including low-scale supporting marina-related services,
 hospitality venues, and overflow carparking
- low scale marine-related tourism and commercial vessel berthing activities, and related hospitality uses in revised Precincts 10A and 10B
- additional open space and improved pedestrian connectivity along the northern arm of the harbour in revised Precinct 11C
- proposed harbour breakwater extension retained for future access and infrastructure purposes at the end of the northern arm of the harbour

- removal of boardwalk in the Mangrove Conversation area in revised Precinct 11A, with improved pedestrian connectivity along existing access roads to the southern arm of the harbour
- relocation of the trawler facility and boat ramps to the northern arm of the harbour was no longer proposed, with the northern arm proposed for low scale tourism activities, hospitality, enhancement of the existing marina and open space for public access
- approximately 26% of the land-side harbour dedicated to open space for public access with a 35% increase in pathway connections improving pedestrian connectivity.

These changes informed the revised draft master plan and aimed to respond to feedback and strike a balance between sustaining a working harbour and maritime operations, while enhancing the experience and access for all harbour users.

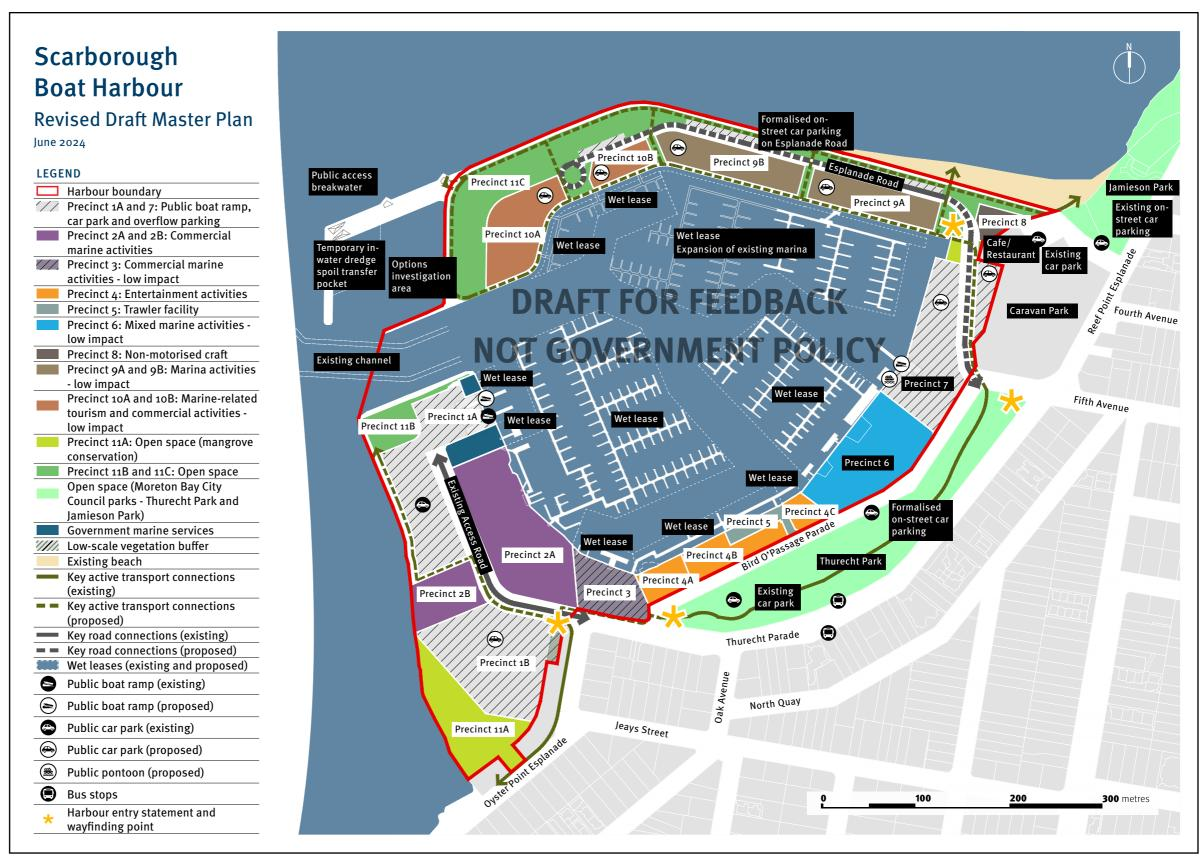


Figure 2 Response to public consultation feedback - draft master plan changes



Phase 3

Additional feedback on public consultation changes to draft master plan

TMR published a revised version of the draft master plan on 7 June 2024 on the project webpage and invited the community and stakeholders to share their feedback from 10 June to 24 June 2024.

TMR also presented the revised draft master plan at a community forum held at the Redcliffe Leagues Club on 8 June 2024, with over 130 attendees including representatives from MBCC, industry and local groups.

The survey content focused on 8 key questions:

- What do you think of the overflow carparking and landscape buffers in the revised Precinct 1B?
- What do you think about the focus towards marina uses in the revised Precincts 9A and 9B?
- What do you think about the retention of the trawler facilities and entertainment uses at their current locations?
- What do you think about the improvements on the northern spit area with a shift towards low scale marina?
- What do you think about retaining and reconfiguring the boat ramp in the revised Precinct 7?
- What do you think of the improvements to open space within the harbour?
- What do you think about the potential road access to the northern arm of the harbour through the revised Precinct 7?
- Do you have any other comments about the potential draft changes?

Engagement insights

A total of 71 survey responses and 13 email responses were received across the feedback period.

Key responses are summarised as follows:

- positive response acknowledging TMR had listened to feedback and tried to find a balance between stakeholders
- support for the revised changes on the northern arm, however many responses still indicated a preference for no development on the northern arm
- concern about the visual amenity and views across the northern arm by managing overall height limits and built form
- localised drainage and flood mitigation remained a concern, and further consideration is required
- management of traffic and parking remain a concern, and further consideration is required
- requests for more collaboration and engagement on the draft master plan, alongside many responses that requested the master plan move into implementation to drive improvements and outcomes.

Quotes from feedback that represent this theme:

"A very good outcome for local residents as it addresses significant traffic and safety concerns held by the community."

2

"Road access is always going to be an issue along with parking as the more people you attract the harder it will be to park and the congestion will get worse."

3

"I'm concerned about potential multi level buildings in the area. A height level of no more than a ground and first level building. I'm dead against any form of high rise."

5

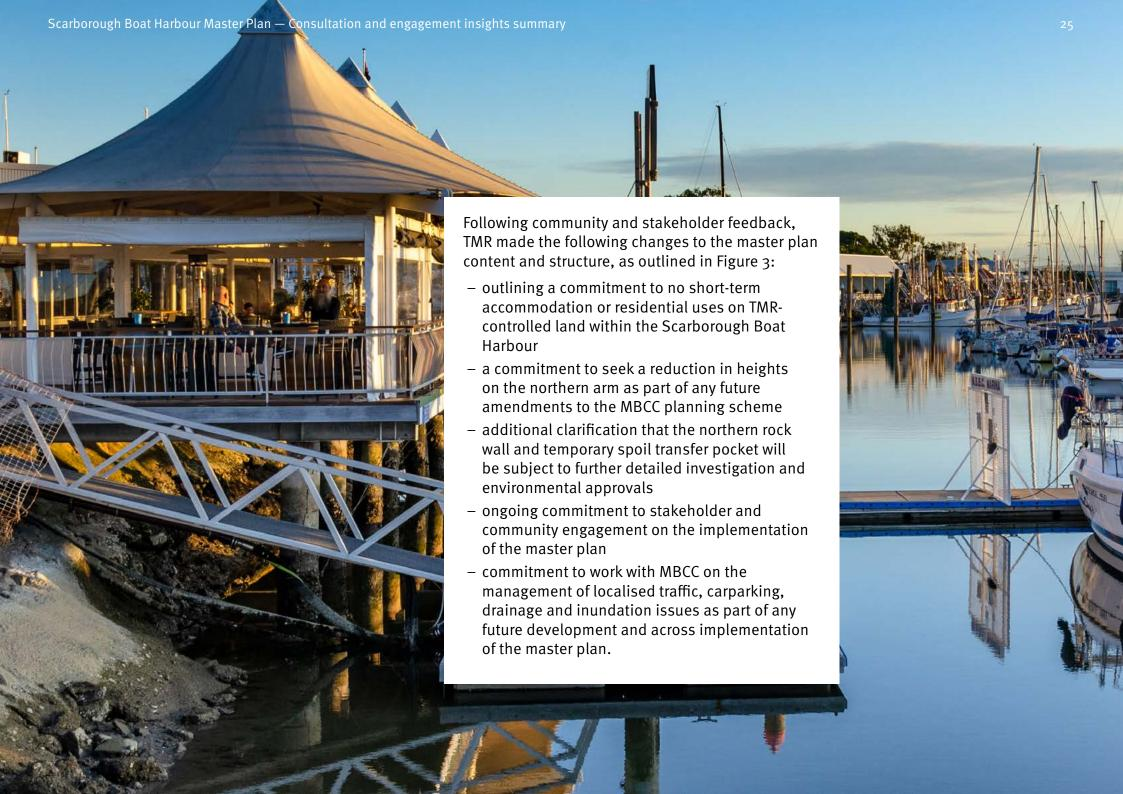
"It's a necessary and adequate compromise. Everyone gets roughly what they want for what is and should remain a working boat harbour. I get the strong impression that the department really did listen and amended the master plan accordingly."

4

"I do not like this.
This area is unspoilt
and enjoyable as it
is. We have berthing,
tourism and hospitality
available across the
harbour."

6

"Supported and that this Precinct should be focused on marine tourism, hospitality, commercial and entertainment activities."



Jamieson

• Fifth Avenue ••

300 metres

Fourth Avenue

Restaurant

Caravan Park

200

point

Scarborough Moreton Bay Marine **Boat Harbour** Park **Master Plan Potential** breakwater Legend and public Precinct 11C Harbour boundary access Precinct 1A, 1B and 7: Public boat ramp, car park and overflow parking Wet lease Options investigation area Precinct 2A and 2B: Commercial marine Precinct 10A Expansion of activities existing marina Precinct 3: Commercial marine activities -Potential low impact dredge spoil in-Precinct 4A, 4B and 4C: Entertainment water transfer activities pocket Precinct 5: Trawler facility Precinct 6: Mixed marine activities - low impact Precinct 8: Non-motorised craft Precinct 9A and 9B: Marina activities - low Precinct 7 Precinct 10A and 10B: Marine-related tourism and commercial activities - low Precinct 1A impact Precinct 11B Precinct 11A: Open space (mangrove conservation) Precinct 6 Precinct 11B and 11C: Open space Open space (Moreton Bay City Council parks - Thurecht Park and Jamieson Park) Government marine services Precinct 4C Low-scale vegetation buffer Precinct 5 Existing beach Thurecht Precinct 4B ★ Key active transport connections (existing) Precinct 2A **←** ★ Key active transport connections (proposed) Precinct 4A Key road connections (existing) Precinct 3 Precinct 2B Key road connections (proposed) ····· Primary active transport network (external) Thurecht Parade Wet leases (existing and proposed) Precinct 1B Public boat ramp (existing) Public boat ramp (proposed) North Quay Public car park (existing) Jeays Street Precinct 11A Public car park (proposed) Public pontoon (proposed) Bus stops 100 Harbour entry statement and wayfinding

Next steps and future engagement

The master plan sets out a long-term vision and will serve as a strategic, non-statutory decision-making tool to guide development and implementation actions over time, including informing infrastructure planning and prioritisation programs. The transition of Scarborough Boat Harbour towards the vision outlined in the master plan will be achieved through a combination of staged improvements and changes to existing infrastructure and new development and leasing opportunities.

Implementation of the master plan will require ongoing engagement and collaboration with MBCC, harbour and industry stakeholders, leaseholders, Traditional Owners and the community.

A stakeholder and community engagement strategy will be prepared to support implementation of the master plan.

For more information, refer to the master plan.

