

Logan and Gold Coast **Faster Rail**

Including Loganlea Station Relocation

Engagement Summary

13 November to 10 December 2023

August 2024









Acknowledgement

The Department of Transport and Main Roads respectfully acknowledges the Traditional Owners and Custodians of the land and waterways.

We pay respect to their Elders past, present and emerging.

TMR recognises those whose ongoing effort to protect and promote Aboriginal and Torres Strait Islander cultures will leave a lasting legacy for future First Nations people.



Artwork "Travelling" by Gilimbaa

Engagement summary

The Logan and Gold Coast Faster Rail (LGC) project will connect growing communities with more frequent and reliable train services between Brisbane, Logan and the Gold Coast.

Key features of the project include:

- approximately 20 kilometres of new tracks and rail systems between Kuraby and Beenleigh station, doubling the corridor from two to four tracks and removing a critical network bottleneck
- improved customer accessibility with upgrades to stations, bus stops and park 'n' ride facilities between Kuraby and Beenleigh, including Loganlea, to be delivered as part of the Loganlea Station Relocation (LSR) project
- significant safety improvements with five level crossing removals at Kuraby, Woodridge, Bethania, Holmview, and Beenleigh, and new road infrastructure
- new and improved active transport (bike riding/ walking) facilities and pathways linking to stations and local communities.

Between 13 November and 10 December 2023, the Department of Transport and Main Roads (TMR) delivered engagement activities for the LGC project to seek community feedback on the latest designs.

Activities included an online engagement hub with:

- surveys
- an interactive map
- a Q&A tool
- a project flythrough video.

In-person information sessions were also held at key locations along the project corridor to provide face-to-face engagement opportunities with the community and stakeholders. Thank you to everyone who shared valuable local knowledge and feedback on the latest designs. Your valuable insights will help to inform procurement activities currently underway, as well as further design development once contractors are appointed.



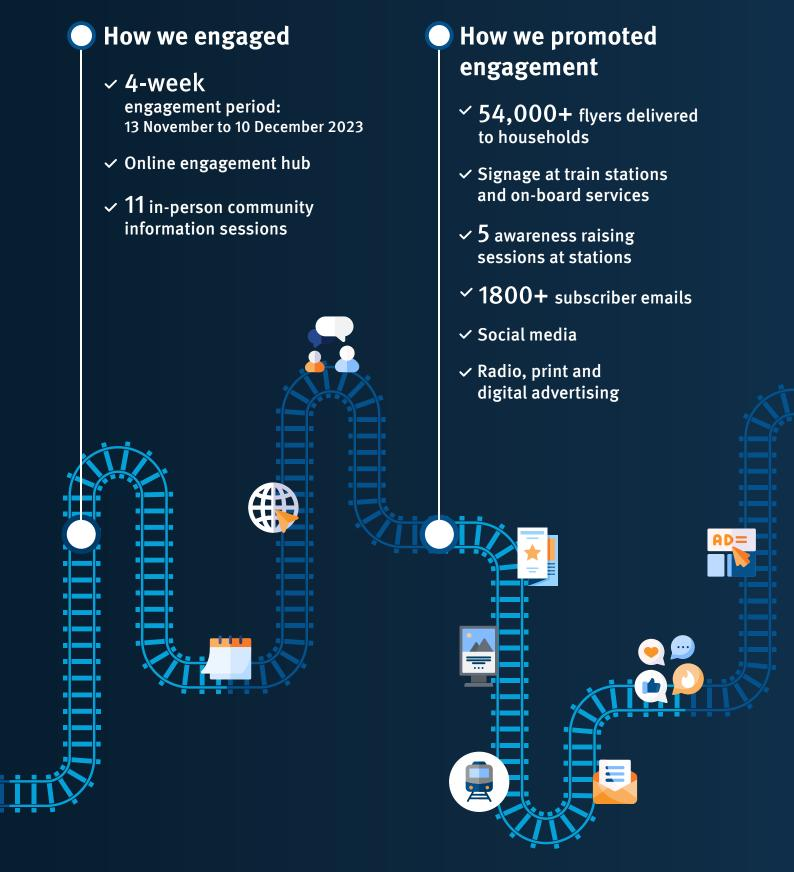
Key themes

The following key themes emerged from the feedback collected across the corridor:

- Future journeys and travel times
- Station upgrades and accessibility improvements
- Active transport connectivity and access
- Bus connections
- Property impacts
- Parking
- Environmental considerations
- Project timeline and disruption management
- Construction impacts and management
- Road changes.

It is acknowledged that this report cannot cover detailed discussions from the consultation process. However, all feedback received during consultation has been formally recorded and considered.

Engagement snapshot





- ✓ Residents and community
- Queensland Rail customers and station staff
- ✓ Elected representatives
- ✓ Local councils
- ✓ Businesses

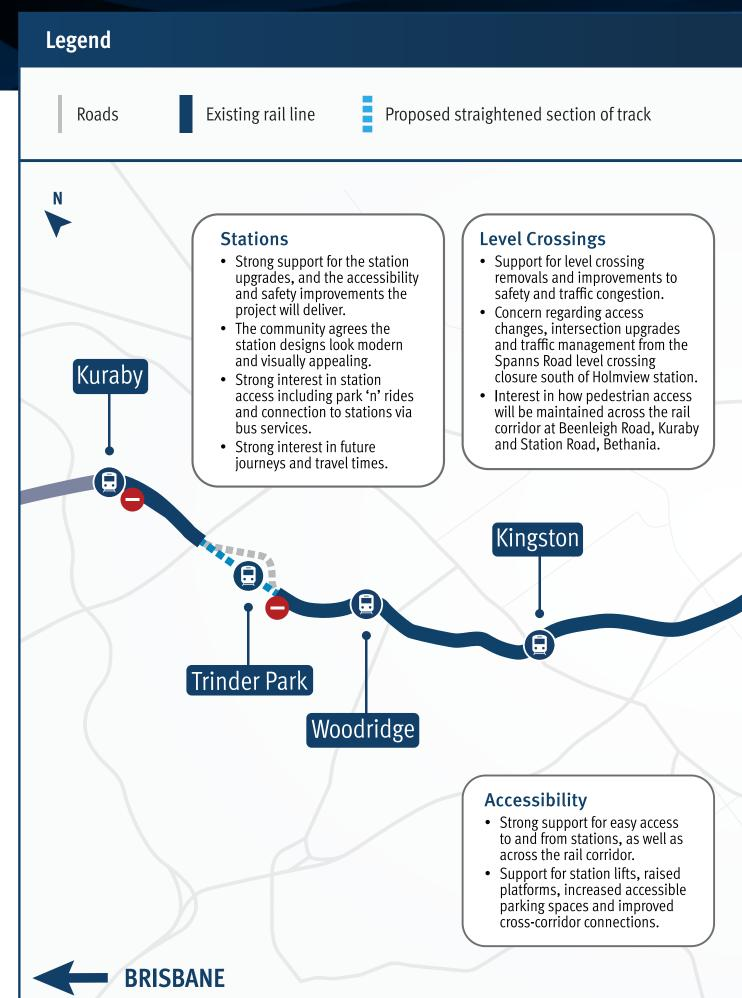
ζ,

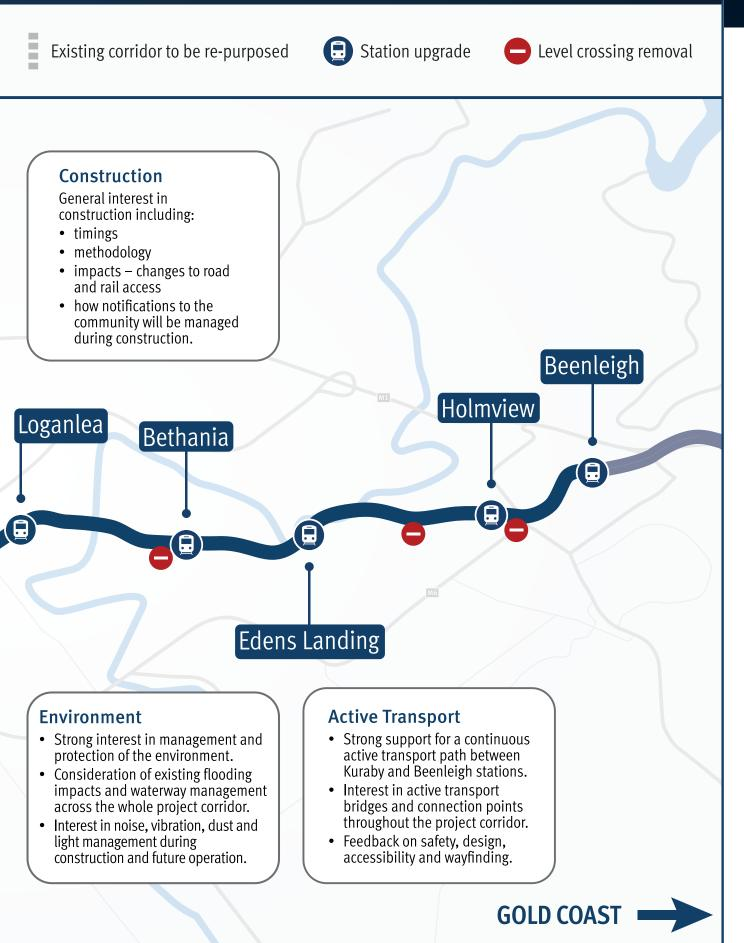
- ✓ Environmental groups
- ✓ Key interest groups

How you participated

- ✓ **50+** Q&As
- ✓ 900+ in-person interactions
- 30,000+ online hub views
- \sim 280+ phone calls
- ~ 180+ emails
- 323 surveys completed
- 13 formal submissions from key stakeholders

What you told us along the corridor





Stations and surrounds

Kuraby

What you told us

- Feedback about improving connections and walkability around Kuraby station and to key locations including Kuraby Mosque, Kuraby State School and residential areas.
- Suggestions for increased park 'n' ride facilities at Kuraby station and better access between accessible parking spaces and station entry point.



What we are doing

- Providing footpaths on both sides of the road-over-rail bridge on Beenleigh Road to improve walkability.
- Continuing to investigate ways to improve walkability of the area.
- Reviewing park 'n' ride facilities across the whole project corridor to balance the need for parking with the land available at stations.

Trinder Park

1

What you told us

- Feedback about pedestrian connections to and from the relocated Trinder Park station and suggestions for access from Acacia Road.
- Feedback regarding environmental management through Acacia Forest and the surrounding area, and environmental offsets.



What we are doing

- Undertaking investigations into pedestrian connectivity from Trinder Park station to Acacia Road.
- Progressing environmental approvals, in line with Australian Government requirements.

83% * agree the removal of the level crossing at Beenleigh Road, Kuraby and supporting upgrades will improve road safety

*Percentage relates to number of survey respondents.

Woodridge

What you told us

- Strong support for the new, wider underpass at Woodridge station to better connect Railway Parade and Station Road, and to improve safety.
- Interest in changes to on-street parking, park 'n' ride location, and precinct planning opportunities as a result of the upgraded station.

6

What we are doing

- Continuing to identify opportunities for enhancements at Woodridge station, including public art.
- Retaining as much on-street parking as possible.

Kingston




What you told us

- Suggestions to better integrate Kingston station with bus connections and pedestrian paths.
- Better integration and connection with Kingston Butter Factory.



What we are doing

• Exploring opportunities for better connections with public and active transport, as well as with the local precinct.



Stations and surrounds

Loganlea

5

What you told us

- Supportive of station relocation, and better connections with Logan Hospital, Loganlea State High School and the TAFE Queensland campus.
- Strong interest in park 'n' ride facilities, given the popularity of Loganlea station and increased demand for train services.
- Interest in road changes and suggestions to improve flow of traffic.

What we are doing

- Due to funding outcomes, TMR has reviewed the design and will provide an at-grade park 'n' ride at the new station, matching the current number of spaces available.
- In addition, TMR is continuing to investigate options to improve connections to Loganlea station, including access to the station by bus, retaining some parking spaces from the existing park 'n' ride, and working with council to identify other land opportunities for development.
- TMR has undertaken a traffic impact analysis to ensure that any changes to the road network do not worsen current traffic conditions.

Bethania

J

6

What you told us

- Support for station accessibility upgrades, and connections across Logan River towards Loganlea.
- Strong interest in local road changes from the Station Road level crossing closure.
- Feedback about past flood events.
- Interest in cross-corridor pedestrian access and active transport connections.
- Strong support for maintaining important local facilities including the community centre, aquatic centre, and shops.



What we are doing

- Investigating ways to better align Page Street and its connection from Station Road to Federation Drive.
- Continuing to undertake flood modelling and detailed assessments to ensure designs are informed by the latest information.
- Exploring improved cross-corridor and active transport connections.
- Continuing to develop the design to ensure key facilities, such as the aquatic centre, are maintained and any impacts are mitigated by the project.

Edens Landing

What you told us

- Feedback about park 'n' ride design and suggestion of more parking spaces to make it easier for people to access the station.
- Interest in active transport corridor connection points through this area.

What we are doing

- Reviewing park 'n' ride facilities across the whole project corridor to balance the need for parking with the land available at stations.
- Exploring connection points with the active transport corridor.

over 50%* use Loganlea station for travelling to work or home

Holmview



8

What you told us

- Community feedback regarding the closure of Spanns Road level crossing and changes in access for residents and businesses.
- Valuable local knowledge shared on flooding and impacts to access during major flood events.



What we are doing

- Reviewing feedback about station location and operation.
- Further assessment of traffic movements and road operations in the area to help inform future stages of design.
- TMR is aware of flood events at various locations along the project corridor and is continuing to undertake flood modelling and detailed assessments to ensure designs are informed by the latest information.

88% * travel by car on a daily basis through the Logan area

*Percentage relates to number of survey respondents.

Stations and surrounds

Beenleigh

What you told us

- Support for the Beenleigh station relocation and concept design.
- Feedback about the need for adequate parking, given the popularity of the station.
- Suggestions for improved station entry points and connectivity with Zander Street and the town square.

What we are doing

- TMR is continuing to investigate parking solutions at the new Beenleigh station, and better public transport connections to support improved access to the station.
- TMR is investigating opportunities to further integrate Beenleigh station with the surrounding area and key locations.

65% * travel by train at least once a week

25%* live in and around Beenleigh

80% * approximately use either Beenleigh or Loganlea station

*Percentage relates to number of survey respondents.

What we heard

66

There should be consideration of a direct connection to Wally Tate Park paths so users don't have to travel all the way around the carparks to get to the station. - Kuraby resident



I think that by upgrading this level crossing would ensure traffic isn't backed up, especially if needing to getting in and out of places surrounding the area. - Kuraby resident



Connecting Acacia Road to Smith Road will be the game changer for the area, looking forward to it. - Trinder Park resident



The overpass should include segregated cycle path as well as continued segration of a km or 2 on each side of the overpass. - Bethania resident

Excellent, a wide straight-through safe underpass will be a great addition to the station, and should be adopted on any new station designs where suitable. - Woodridge resident



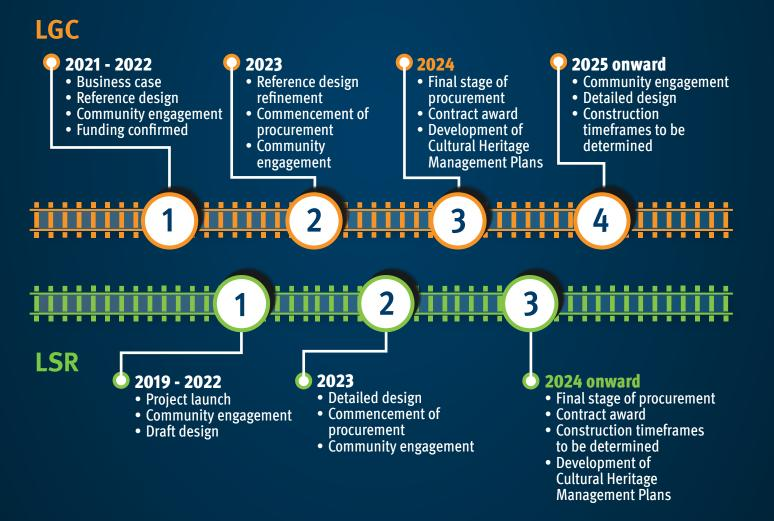
Fantastic idea. Will use active transport more frequently. I am an OT (Occupational Therapist) and this will improve community access for my clients. - Active Transport user

Next steps

Community feedback on the LGC reference design will help to inform procurement activities currently underway, as well as further design development once contractors are appointed.

We will keep the community updated on outcomes and opportunities for further input.

Project timeline



Future dates are anticipated only and subject to change.

Stay informed

Keep up to date with the latest project information by signing up for project updates via our website, tmr.qld.gov.au/logangoldcoastrail or emailing us at logangoldcoastrail@tmr.qld.gov.au.

Logan and Gold Coast Faster Rail is part of Queensland's Big Build.

The Queensland Government is continuing to deliver the economic and social infrastructure needed to support our growing state.



Contact us

- 🕐 Phone: **1800 957 066** (Monday to Friday, 9am 5pm)
- (Email: logangoldcoastrail@tmr.qld.gov.au
- Website: tmr.qld.gov.au/logangoldcoastrail
- **Contact us for alternative accessible formats**

13 QGOV (13 74 68) www.tmr.qld.gov.au | www.qld.gov.au